Water abstractions and their effects on river flows

Dan Clark Senior Hydrological Scientist



Overview

- Hydrology background
 High and low flows
- Abstraction
 - Surface water and groundwater
- Orari case study



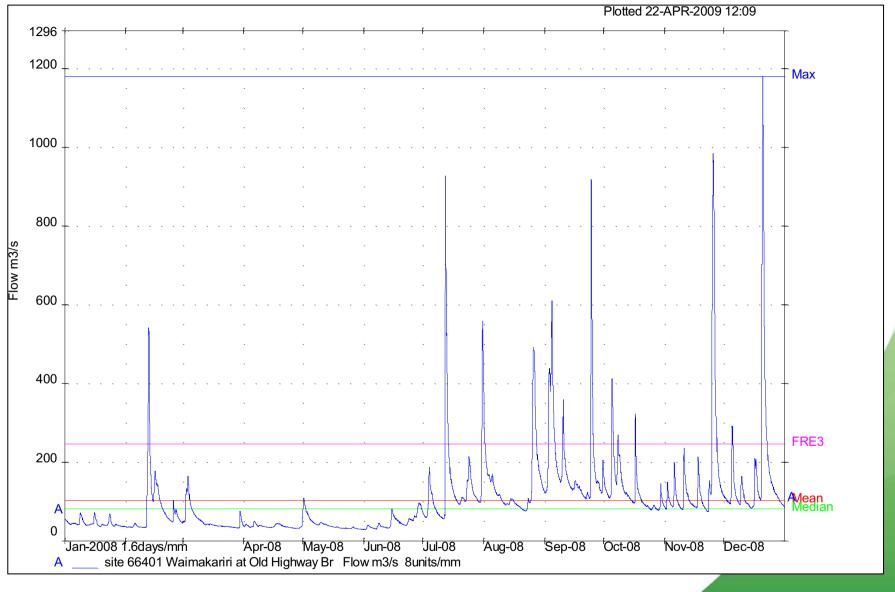
Orari River 1986



High flows

- Max Flow
 - Maximum recorded flow
- Mean Flow
 - Average flow for a period
- Median Flow
 - Flow where half flow is above and half below
- FRE3 (3 x median flow)
 - Figure of ecological importance, the number of times that river flows reach this level is important when looking at the flow regime.





Canterbury Regional Council Kaunihera Taiao ki Waitaha

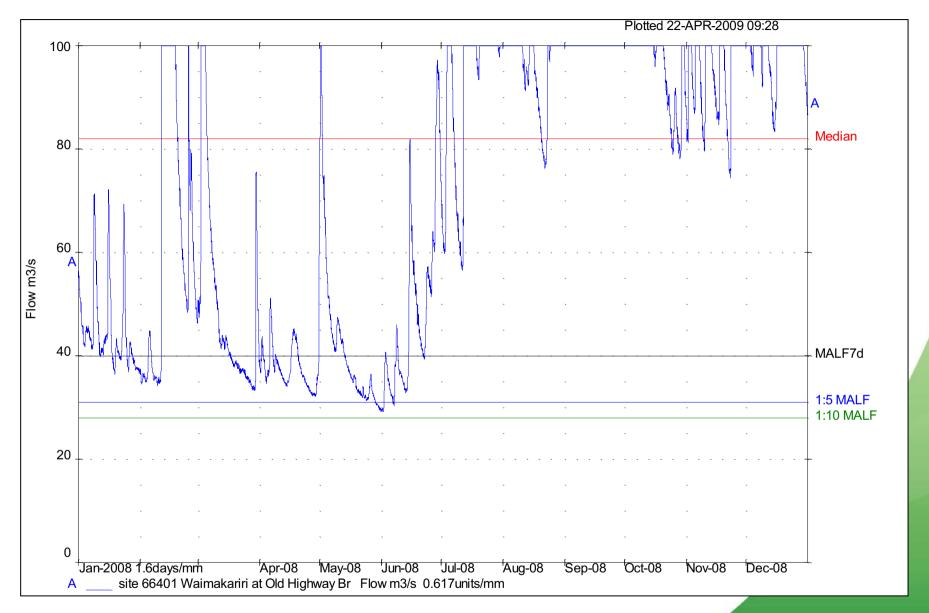
Orari River



Low flows

- ALF (Annual Low Flow)
 - Minimum flow recorded at a site in a year
- MALF (Mean Annual Low Flow)
 - Average of minimum flows over a period of years
- MALF(7d)
 - Long term average flow of 7 lowest consecutive days that occur in each year
 - MALF(7d) will be higher than MALF
 - 7 day duration chosen to remove anomalies
 - 90% 7dMALF often used as environmental minimum

anterhu



Environment Canterbury Regional Council Kaunihera Taiao ki Waitaha

Minimum flows and allocation

- Minimum flow = Trigger flow at which abstraction must cease
- Allocation = Amount of water which may be taken from the river or groundwater by consent holders



Surface water abstraction

The effects of surface water abstractions vary depending on the minimum flow set and the size of the allocation granted



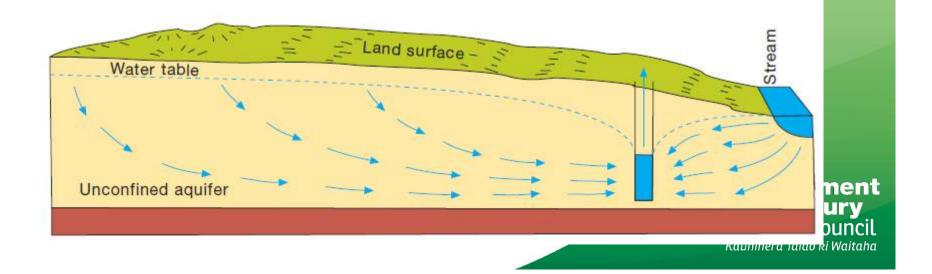
A and B allocations

A block	B block	
Lowest minimum flow	Higher minimum flow	
Most reliable water	Lower reliability	
Run of river takes	Often takes to storage	
Affects lower river flows, eg MALF7d, length of dry reaches, duration of low flows	Affects higher river flows, eg freshes, flushing flows	

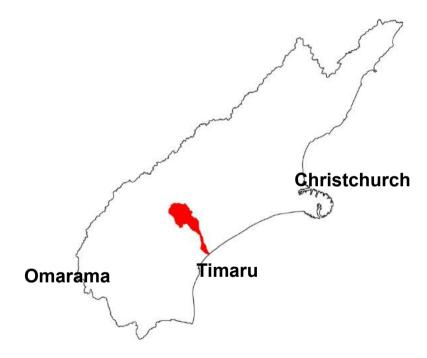


Groundwater abstraction

- Effect of groundwater pumping on stream flow is dependent on proximity of stream, rate and aquifer properties
- This is described as stream depletion

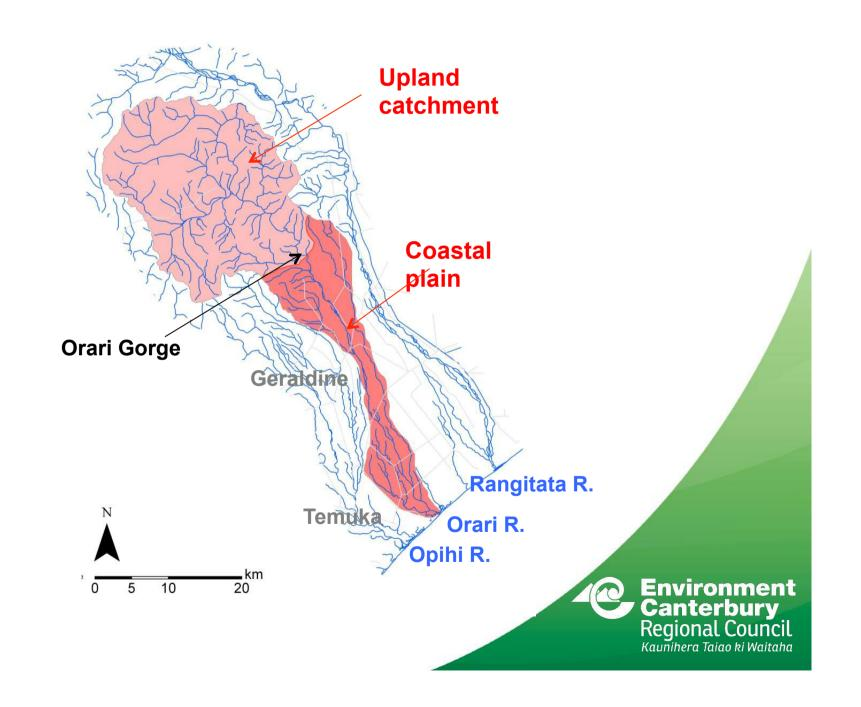


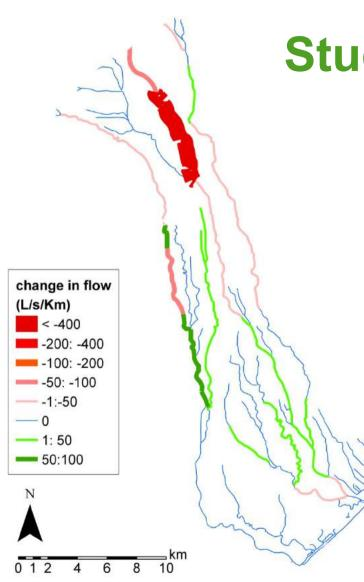
Orari River case study



2010 study by Burbery and Ritson to investigate the surface water and groundwater resource







Study findings

- Mapped losses and gains
- Limited groundwater storage within the system



How the study was used

- Orari flow plan
 - Includes the stream depleting component of groundwater in surface allocation
 - Minimum flows to control stream depleters
 - Conjunctive use zone



Acknowledgements

- Lee Burbury (ESR)
- Jen Dodson (Ecan)

